



JFNP IMPROVEMENT PROJECT PARK HUB DAY USE AREA - PLAN SWAN REGION/ PERTH HILLS DISTRICT

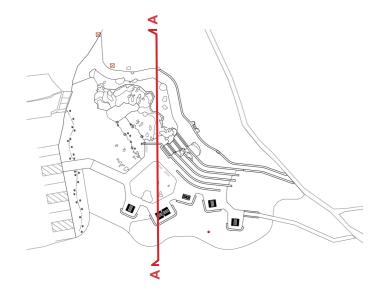
Designer/s: BS/ BF Scale: 1:250 @A1

N (T Date: 14/05/23 Project Number: \$2202 Sheet no. 1 of 3 Picnic and barbeques, nestled into existing trees provide all ability access from the carpark. Tree planting to regenerate the natural tree canopy of the ridge and endemic understory planting will occcur over the next 12 months.

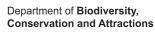
A gravel pathway flanked by the swale



The rock outcrop between the upper _ and lower carpark will provide an attractive water drainage solution.



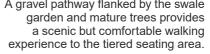






JFNP IMPROVEMENT PROJECT PARK HUB DAY USE AREA - SECTION A

SWAN REGION/ PERTH HILLS DISTRICT





Swale garden beds below the outcrop help manage water by increasing soil filtration.



Date: **14/05/23** Project Number

